

AIRPORT WEST

Suburb Report

Know your neighbourhood.



Property Prices

Median House Price

Median Unit Price

Median

Quarterly Price Change

Median

Quarterly Price Change

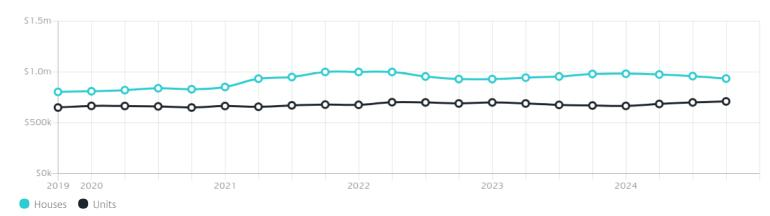
\$935k


-2.47% \

\$710k

1.42%

Quarterly Price Change





1

Surrounding Suburbs

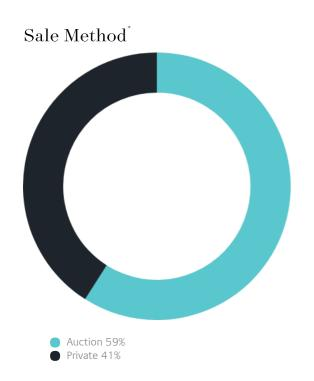
Median House Sale Price



Median Unit Sale Price

Strathmore \$760,000	
Niddrie \$746,250	
Airport West \$710,000	
Oak Park \$665,000	
Hadfield \$640,000	
Glenroy \$609,000	
Tullamarine \$545,000	

Sales Snapshot



Auction Clearance Rate

76.92%

Median Days on Market

29 days

Average Hold Period^{*}

6.0 years

Insights

Dwelling Type

Houses 63%
Units 37%

Ownership

Owned Outright 41% Mortgaged 34% Rented 25%

Population

8,173

Median Asking Rent per week*

\$600

Population Growth

8.05%

Rental Yield*

3.16%

Median Age[^]

39 years

Median Household Size

2.3 people

Sold Properties

Discover a snapshot of the most recent results for this suburb, to view the full 12 months of sales history, please go to jelliscraig.com.au/suburbinsights

Address		Bedrooms	Туре	Price	Sold
	301/8 Webb Rd Airport West	1	Apartment	\$352,000	22 Jan 2025
	145 Victory Rd Airport West	3	House	\$685,000	21 Jan 2025
	53 Elstone Av Airport West	3	House	\$1,040,000	20 Jan 2025
	147 Marshall Rd Airport West	3	Unit	\$657,000	18 Jan 2025
	4 Sexton St Airport West	3	House	\$720,000	10 Jan 2025
	151 Victory Rd AIRPORT WEST	3	House	\$895,000	18 Dec 2024
A - C	137 Marshall Rd Airport West	3	House	\$925,000	14 Dec 2024
	85 Victory Rd Airport West	4	House	\$1,120,000	14 Dec 2024
	3/73 Hawker St Airport West	2	Unit	\$630,000	14 Dec 2024
	55 Laurence Av Airport West	3	Townhouse	\$900,000	13 Dec 2024
	3/24 Bowes Av Airport West	3	Townhouse	\$795,000	11 Dec 2024
	222a Parer Rd Airport West	3	House	\$825,000	08 Dec 2024

AIRPORT WEST SUBURB REPORT

Sold Properties^a

Address		Bedrooms	Туре	Price	Sold
	69 Hawker St Airport West	3	House	\$942,500	07 Dec 2024
	26a Walters Av Airport West	2	Unit	\$550,000	05 Dec 2024
	45 Hillside Gr AIRPORT WEST	4	House	\$1,300,000	03 Dec 2024
	78 Marshall Rd Airport West	4	House	\$850,000	02 Dec 2024
	3/86 Marshall Rd Airport West	2	Unit	\$591,000	02 Dec 2024
Para III	43a Creswell Av Airport West	3	House	\$920,000	30 Nov 2024
	120 Bowes Av Airport West	3	House	\$875,000	28 Nov 2024
	4/32 Earl St Airport West	2	Townhouse	\$580,000	27 Nov 2024
	5/11 Ian Cr Airport West	3	Townhouse	\$960,000	26 Nov 2024
	21 Cameron St Airport West	2	House	\$1,050,000	25 Nov 2024
	1/54 Hawker St Airport West	3	Unit	\$720,000	23 Nov 2024
550m²	47 Roberts Rd Airport West	3	House	\$780,000	22 Nov 2024

AIRPORT WEST SUBURB REPORT

Sold Properties^a

Address		Bedrooms	Туре	Price	Sold
	240 Parer Rd Airport West	4	House	\$1,135,000	21 Nov 2024
	4/44 Walters Av Airport West	2	Unit	\$632,000	18 Nov 2024
	88 Parer Rd Airport West	2	House	\$906,000	16 Nov 2024
No.	50a Victory Rd Airport West	3	House	\$841,000	16 Nov 2024
	4/22 Mcnamara Av Airport West	3	Flat/Unit/Apartment	\$720,000	16 Nov 2024
	6/11 Ian Cr Airport West	2	Townhouse	\$711,500	11 Nov 2024
	12 Kittyhawk Ct Airport West	3	House	\$775,000	09 Nov 2024
	15 North St Airport West	4	House	\$932,500	09 Nov 2024
	1/155 Parer Rd AIRPORT WEST	3	House	\$600,000	09 Nov 2024
Parents.	119 Bowes Av Airport West	4	House	\$970,200	09 Nov 2024
	1/39 York St Airport West	3	Townhouse	\$870,000	09 Nov 2024
	155 Parer Rd Airport West	3	House	\$600,000	09 Nov 2024



Moonee Valley Office Level 1, 1070 Mt Alexander Road, Essendon 03 9379 2000

jelliscraig.com.au

Data is current as of PDF generation date 01/02/2025

- * Updated Quarterly for the past 12 months
- ^ Updated daily for the past quarter
- ~ Updated daily: 33 recent results.

This publication contains data, analytics, statistics and other information supplied by PROPERTYDATAONLINE PTY LTD (PropertyData). The data provided in this publication is of a general nature and should not be construed as specific advice or relied upon in lieu of appropriate professional advice.

PropertyData relies upon data supplied by third parties and while the data is checked and reviewed, PropertyData does not warrant the accuracy or completeness of the information to the full extent permitted by the law and excludes all loss or damage howsoever arising (including through negligence) in connection with the data supplied by PropertyData. The State of Victoria owns the copyright in the Property Sales Data and reproduction of that data in any way without the consent of the State of Victoria will constitute a breach of the Copyright Act 1968 (cth). The State of Victoria does not warrant the accuracy or completeness of the Property Sales Data and any person using or relying upon such information does so on the basis that the State of Victoria accepts no responsibility or liability whatsoever for any errors, faults, defects or omissions in the information supplied.