

AIRPORT WEST

# Suburb Report

Know your neighbourhood.



## Property Prices

Median House Price

Median Unit Price

Median

Quarterly Price Change

Median

Quarterly Price Change

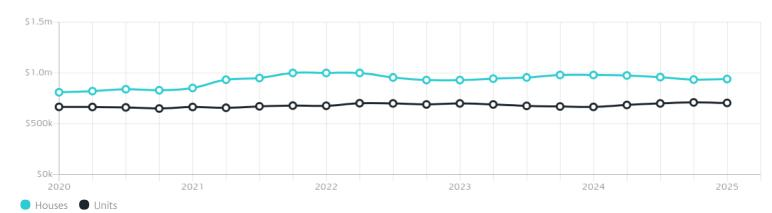
\$940k


0.53% ↑

\$705k

-0.70% \

### Quarterly Price Change





1

## Surrounding Suburbs

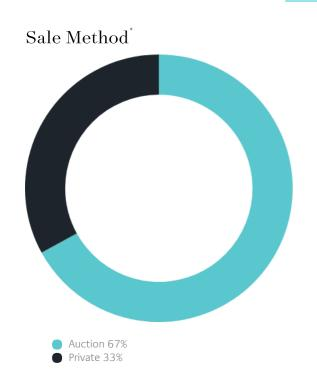
#### Median House Sale Price



#### Median Unit Sale Price

Strathmore \$835,000	
Niddrie \$741,250	
Airport West \$710,000	
Oak Park \$665,000	
Hadfield \$630,000	
Glenroy \$598,000	
Tullamarine \$556,000	

## Sales Snapshot



Auction Clearance Rate

73.58%

Median Days on Market

32 days

Average Hold Period<sup>\*</sup>

6.0 years

## Insights

Dwelling Type

Houses 63%
Units 37%

Population

8,173

Population Growth

8.05%

Median Age<sup>^</sup>

39 years

Ownership



Owned Outright 41% Mortgaged 34% Rented 25%

Median Asking Rent per week\*

\$600

Rental Yield\*

3.16%

Median Household Size

2.3 people

## Sold Properties<sup>a</sup>

Discover a snapshot of the most recent results for this suburb, to view the full 12 months of sales history, please go to jelliscraig.com.au/suburbinsights

Address		Bedrooms	Туре	Price	Sold
	1 Highlands Av Airport West	3	House	\$900,000	31 May 2025
	2/104 Roberts Rd Airport West	2	Townhouse	\$690,000	30 May 2025
11111	1/104 Roberts Rd Airport West	3	Townhouse	\$905,000	24 May 2025
	1/36 Fullarton Rd Airport West	2	Townhouse	\$500,000	23 May 2025
	1/80 Hawker St AIRPORT WEST	3	Townhouse	\$785,000	20 May 2025
	149 Victory Rd Airport West	3	House	\$900,000	13 May 2025
	4/80 Mcintosh St Airport West	2	Unit	\$620,000	13 May 2025
	23 Cameron St Airport West	3	House	\$760,000	10 May 2025
	1/48 Cameron St Airport West	4	Townhouse	\$1,230,000	10 May 2025
	17 Etzel St Airport West	3	House	\$931,000	10 May 2025
	4/9 West Ct Airport West	2	Townhouse	\$575,000	08 May 2025
	103/8 Webb Rd Airport West	2	Apartment	\$385,000	08 May 2025

#### AIRPORT WEST SUBURB REPORT

# Sold Properties<sup>a</sup>

Address		Bedrooms	Туре	Price	Sold
	10/11 Ian Cr Airport West	2	Townhouse	\$670,000	07 May 2025
	11 Cameron St Airport West	3	Unit	\$814,000	03 May 2025
	192 Parer Rd Airport West	3	House	\$900,000	03 May 2025
	168 Parer Rd Airport West	3	Townhouse	\$952,000	03 May 2025
	60 Creswell Av Airport West	3	Unit	\$720,000	03 May 2025
	2 Parkview St Airport West	3	House	\$1,190,000	03 May 2025
	1/11 Ian Cr Airport West	4	Townhouse	\$1,230,000	03 May 2025
	3/48 Mcintosh St Airport West	2	Townhouse	\$660,000	02 May 2025
	2/82 Mcintosh St Airport West	2	Townhouse	\$655,000	28 Apr 2025
	3/88 McNamara Av Airport West	3	Unit	\$725,000	23 Apr 2025
	132a Victory Rd Airport West	3	House	\$1,010,000	22 Apr 2025
	1/32 Mcnamara Av Airport West	3	Flat/Unit/Apartment	\$780,000	22 Apr 2025

#### AIRPORT WEST SUBURB REPORT

# Sold Properties<sup>2</sup>

Address		Bedrooms	Туре	Price	Sold
	56 Mcintosh St Airport West	3	House	\$1,110,000	17 Apr 2025
	71 Kingsley Rd Airport West	3	House	\$915,000	15 Apr 2025
	49 Coniston Av Airport West	5	House	\$1,125,000	14 Apr 2025
	3/48 Earl St Airport West	3	Unit	\$680,000	14 Apr 2025
	32 Coniston Av Airport West	3	House	\$960,000	13 Apr 2025
	26a Hart St Airport West	3	Villa	\$780,000	12 Apr 2025
	1/70 Halsey Rd Airport West	4	Townhouse	\$980,000	12 Apr 2025
	25 Thomas St Airport West	2	Unit	\$719,000	12 Apr 2025
	55a Laurence Av Airport West	3	Townhouse	\$945,000	12 Apr 2025
	9 Olive Gr AIRPORT WEST	3	House	\$910,000	12 Apr 2025
	5/4 Kitson Cr Airport West	2	Townhouse	\$665,000	12 Apr 2025
	19 Creswell Av Airport West	4	House	\$1,300,000	10 Apr 2025



Moonee Valley Office Level 1, 1070 Mt Alexander Road, Essendon 03 9379 2000

jelliscraig.com.au

Data is current as of PDF generation date 01/06/2025

- \* Updated Quarterly for the past 12 months
- ^ Updated daily for the past quarter
- ~ Updated daily: 33 recent results.

This publication contains data, analytics, statistics and other information supplied by PROPERTYDATAONLINE PTY LTD (PropertyData). The data provided in this publication is of a general nature and should not be construed as specific advice or relied upon in lieu of appropriate professional advice.

PropertyData relies upon data supplied by third parties and while the data is checked and reviewed, PropertyData does not warrant the accuracy or completeness of the information to the full extent permitted by the law and excludes all loss or damage howsoever arising (including through negligence) in connection with the data supplied by PropertyData. The State of Victoria owns the copyright in the Property Sales Data and reproduction of that data in any way without the consent of the State of Victoria will constitute a breach of the Copyright Act 1968 (cth). The State of Victoria does not warrant the accuracy or completeness of the Property Sales Data and any person using or relying upon such information does so on the basis that the State of Victoria accepts no responsibility or liability whatsoever for any errors, faults, defects or omissions in the information supplied.