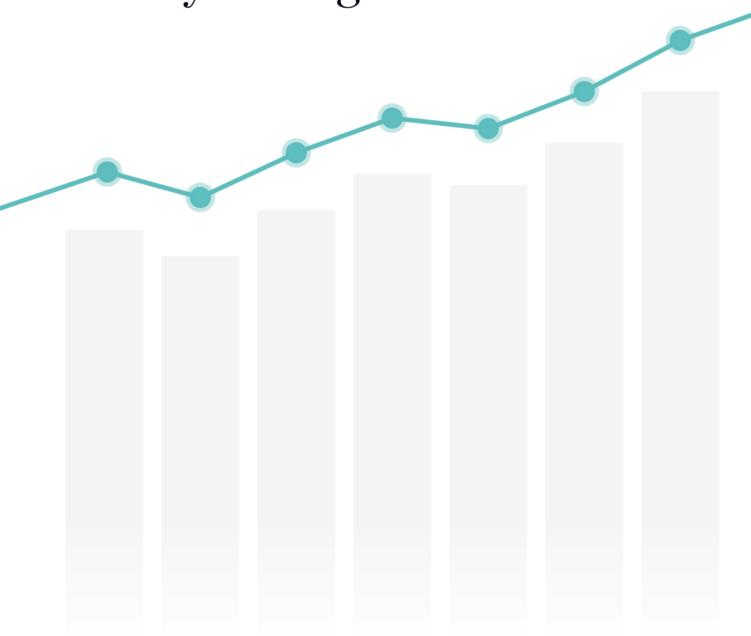
Jellis Craig

BURWOOD

Suburb Report

Know your neighbourhood.



Property Prices

Median House Price

Median Unit Price

Median

Quarterly Price Change

Median

Quarterly Price Change

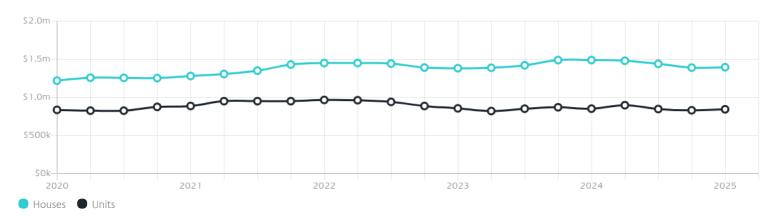
\$1.40m

0.35% ↑

\$844k

1.62% ↑

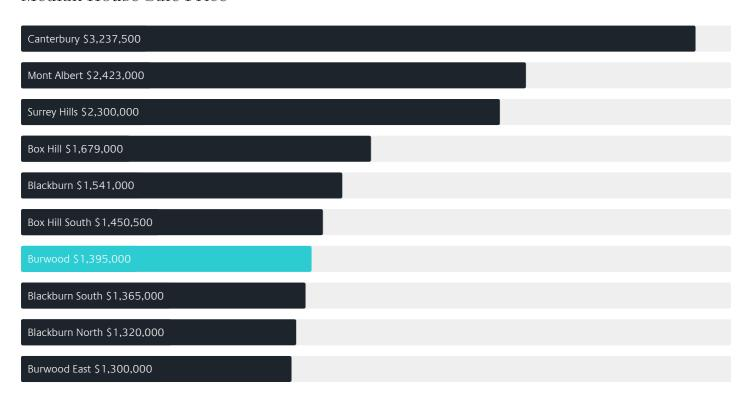
Quarterly Price Change





Surrounding Suburbs

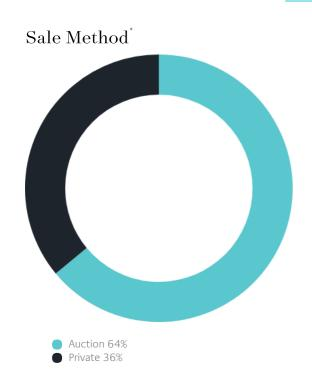
Median House Sale Price



Median Unit Sale Price

Canterbury \$1,010,000
Blackburn North \$950,000
Blackburn South \$910,000
Box Hill South \$900,444
Surrey Hills \$855,000
Burwood \$843,500
Mont Albert \$800,000
Blackburn \$701,000
Burwood East \$605,000
Box Hill \$560,000

Sales Snapshot



Auction Clearance Rate

84.31%

Median Days on Market

27 days

Average Hold Period*

6.9 years

Insights

Dwelling Type

Houses 58%
Units 42%

Population [^]

15,147

Population Growth

0.85%

Median Age[^]

34 years

Ownership



Owned Outright 35% Mortgaged 31% Rented 34%

Median Asking Rent per week*

\$670

Rental Yield*

2.37%

Median Household Size

2.5 people

Sold Properties

Discover a snapshot of the most recent results for this suburb, to view the full 12 months of sales history, please go to jelliscraig.com.au/suburbinsights

Address		Bedrooms	Туре	Price	Sold
	10a Poole St Burwood	4	House	\$1,505,000	26 Apr 2025
	8 Fletcher Pde Burwood	4	House	\$1,451,000	26 Apr 2025
	2/45-47 Greenwood St Burwood	3	Townhouse	\$1,100,000	23 Apr 2025
	2/22 Summit Rd BURWOOD	3	Townhouse	\$1,028,000	22 Apr 2025
	2A Ivy St Burwood	5	House	\$1,670,000	12 Apr 2025
	105 Parer St Burwood	3	House	\$1,611,500	12 Apr 2025
	106/326-328 Burwood Hwy Burwood	2	Apartment	\$491,000	08 Apr 2025
	40 Peacock St Burwood	3	House	\$1,112,000	05 Apr 2025
	5/25-29 Roslyn St Burwood	2	Townhouse	\$730,000	05 Apr 2025
10.	11 Winton St Burwood	3	House	\$1,275,000	29 Mar 2025
	3/38 Station St Burwood	4	Townhouse	\$1,050,000	29 Mar 2025
	2/9 Edwards St Burwood	5	Unit	\$792,000	29 Mar 2025

BURWOOD SUBURB REPORT

Sold Properties²

Address		Bedrooms	Туре	Price	Sold
	11 Cromwell St Burwood	3	House	\$1,380,000	29 Mar 2025
	2/117 Station St Burwood	2	Unit	\$800,000	29 Mar 2025
	203/224-226 Burwood Hwy Burwood	1	Apartment	\$131,000	28 Mar 2025
	6 Woolcock CI BURWOOD	4	House	\$1,608,000	27 Mar 2025
	208/373-377 Burwood Hwy Burwood	1	Apartment	\$330,000	27 Mar 2025
	1/411-413 Highbury Rd Burwood	3	Townhouse	\$903,000	22 Mar 2025
	1/47 Station St Burwood	4	Townhouse	\$1,111,000	22 Mar 2025
	2/372 Burwood Hwy Burwood	3	Townhouse	\$730,000	21 Mar 2025
1,003m	4 Fletcher Pde Burwood	3	Land	\$1,920,000	19 Mar 2025
	211B/57 Middleborough Rd Burwood	2	Apartment	\$510,000	19 Mar 2025
	2/25 Roslyn St Burwood	2	Townhouse	\$800,000	16 Mar 2025
	90 Roslyn St Burwood	4	House	\$1,897,000	15 Mar 2025

BURWOOD SUBURB REPORT

Sold Properties²

Address		Bedrooms	Туре	Price	Sold
	2 Bentham Ct Burwood	4	House	\$1,535,000	15 Mar 2025
	1/12 Sinnott St BURWOOD	3	Flat/Unit/Apartment	\$745,000	11 Mar 2025
	121A/399 Burwood Hwy Burwood	1	Apartment	\$335,000	10 Mar 2025
	1a Donald Rd Burwood	3	House	\$1,530,000	04 Mar 2025
	4/53 Elgar Rd Burwood	3	Townhouse	\$890,000	01 Mar 2025
	2/6 Fletcher Pde Burwood	3	House	\$966,000	01 Mar 2025
© Polestent	5/1a Hastings St Burwood	2	Unit	\$925,000	22 Feb 2025
	3/55 Andrews St Burwood	4	Townhouse	\$1,400,000	22 Feb 2025
Marin Marin	301/310 Burwood Hwy Burwood	2	Strata Unit/Flat	\$307,000	21 Feb 2025
	303/260 Burwood Hwy Burwood	3	Apartment	\$611,000	19 Feb 2025
	21 Bronte Av Burwood	4	House	\$1,630,000	15 Feb 2025
	47 Brockhoff Dr Burwood	4	House	\$1,670,000	15 Feb 2025



Glen Iris Office 45 High St, Glen Iris 03 9810 5000

jelliscraig.com.au

Data is current as of PDF generation date 01/05/2025

- * Updated Quarterly for the past 12 months
- ^ Updated daily for the past quarter
- ~ Updated daily: 33 recent results.

This publication contains data, analytics, statistics and other information supplied by PROPERTYDATAONLINE PTY LTD (PropertyData). The data provided in this publication is of a general nature and should not be construed as specific advice or relied upon in lieu of appropriate professional advice.

PropertyData relies upon data supplied by third parties and while the data is checked and reviewed, PropertyData does not warrant the accuracy or completeness of the information to the full extent permitted by the law and excludes all loss or damage howsoever arising (including through negligence) in connection with the data supplied by PropertyData. The State of Victoria owns the copyright in the Property Sales Data and reproduction of that data in any way without the consent of the State of Victoria will constitute a breach of the Copyright Act 1968 (cth). The State of Victoria does not warrant the accuracy or completeness of the Property Sales Data and any person using or relying upon such information does so on the basis that the State of Victoria accepts no responsibility or liability whatsoever for any errors, faults, defects or omissions in the information supplied.