# Suburb INSIGHTS

3122 HAWTHORN









Jellis Craig

### Property Prices

Median House Price

Median Unit Price

Median

Quarterly Price Change

Median

Quarterly Price Change

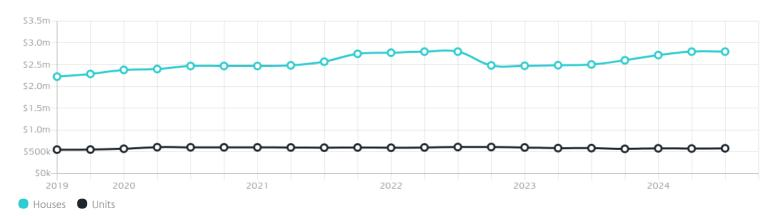
\$2.80m

0.00%

\$580k

0.82% ↑

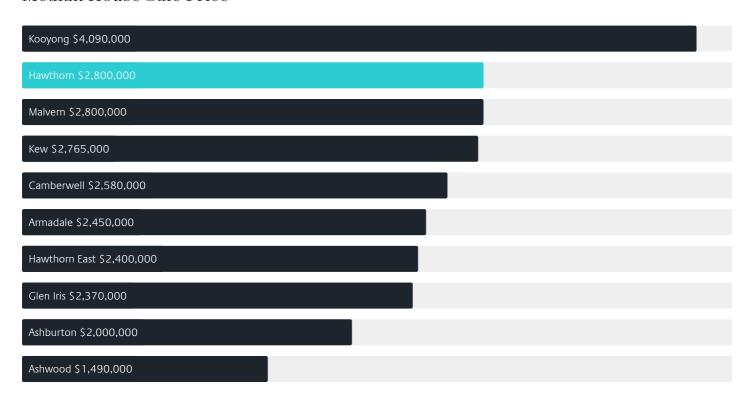
#### Quarterly Price Change





### Surrounding Suburbs

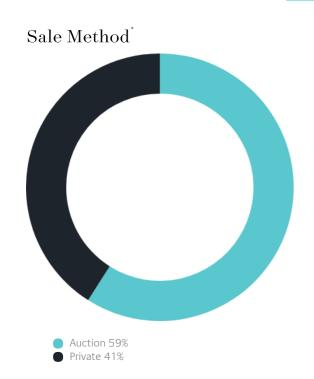
#### Median House Sale Price



#### Median Unit Sale Price

Ashburton \$1,516,000
Kooyong \$1,300,750
Ashwood \$1,270,000
Camberwell \$890,000
Kew \$786,000
Glen Iris \$705,000
Armadale \$692,500
Malvern \$679,250
Hawthorn East \$595,000
Hawthorn \$580,000

### Sales Snapshot



Auction Clearance Rate

70.54%

Median Days on Market

26 days

Average Hold Period\*

8.9 years

#### Insights

Dwelling Type



Population <sup>^</sup>

22,322

Population Growth

-5.06%

Median Age<sup>^</sup>

34 years

Ownership



Owned Outright 30% Mortgaged 28% Rented 43%

Median Asking Rent per week\*

\$925

Rental Yield\*

1.72%

Median Household Size

2.1 people

## Sold Properties

Discover a snapshot of the most recent results for this suburb, to view the full 12 months of sales history, please go to jelliscraig.com.au/suburbinsights

Address		Bedrooms	Туре	Price	Sold
	1/7 Vicars St Hawthorn	4	House	\$1,970,000	30 Nov 2024
	225/311 Burwood Rd Hawthorn	1	Apartment	\$360,000	20 Nov 2024
	45 Hill St Hawthorn	4	House	\$2,360,000	16 Nov 2024
E	12/22 Wattle Rd Hawthorn	2	Apartment	\$642,000	16 Nov 2024
	1/44 Elphin Gr Hawthorn	2	Apartment	\$501,000	16 Nov 2024
	5/177 Power St Hawthorn	2	Apartment	\$690,000	07 Nov 2024
EXTENSION OF THE PROPERTY OF T	26/219-227 Auburn Rd Hawthorn	2	Apartment	\$670,000	02 Nov 2024
	2/28 Elm St Hawthorn	1	Apartment	\$430,000	01 Nov 2024
	205/2 Tweed St Hawthorn	1	Apartment	\$390,000	30 Oct 2024
	1 Osborne Ct Hawthorn	3	House	\$2,400,000	29 Oct 2024
	106/311 Burwood Rd Hawthorn	1	Apartment	\$375,000	28 Oct 2024
	22/174 Power St Hawthorn	2	Apartment	\$575,000	28 Oct 2024

# Sold Properties

Address		Bedrooms	Туре	Price	Sold
	3/11 Findon St Hawthorn	1	Unit	\$205,000	26 Oct 2024
	18 Lennox St Hawthorn	3	House	\$2,204,000	26 Oct 2024
	5/9 Fordholm Rd Hawthorn	2	Apartment	\$750,000	26 Oct 2024
	5/40 Creswick St Hawthorn	3	Apartment	\$840,000	26 Oct 2024
	10/219-227 Auburn Rd Hawthorn	1	Apartment	\$220,000	26 Oct 2024
	2/1 Muir St Hawthorn	2	Unit	\$1,105,000	26 Oct 2024
	23 Johnson St Hawthorn	5	House	\$3,100,000	26 Oct 2024
	G10/567 Glenferrie Rd Hawthorn	2	Apartment	\$598,000	25 Oct 2024
	604/1 Glenferrie Pl Hawthorn	1	Strata Unit/Flat	\$135,000	24 Oct 2024
	47 Illawarra Rd Hawthorn	4	House	\$3,750,000	23 Oct 2024
	218/81 Riversdale Rd Hawthorn	2	Strata Unit/Flat	\$635,000	22 Oct 2024
	8/185 Auburn Rd Hawthorn	2	Unit	\$715,000	21 Oct 2024

# Sold Properties

Address		Bedrooms	Туре	Price	Sold
	14/28 Burwood Rd Hawthorn	1	Unit	\$490,000	21 Oct 2024
	9/136 Church St HAWTHORN	2	Apartment	\$800,000	18 Oct 2024
	2/127 Riversdale Rd Hawthorn	2	Apartment	\$540,000	17 Oct 2024
	4/14 Grove Rd Hawthorn	2	Apartment	\$550,000	17 Oct 2024
	41/65-69 Riversdale Rd Hawthorn	2	Strata Unit/Flat	\$450,000	17 Oct 2024
	1/11 Hill St Hawthorn	2	Unit	\$575,000	16 Oct 2024
	4/2 Lisson Gr Hawthorn	2	Unit	\$700,000	15 Oct 2024
	6/165 Power St Hawthorn	2	Apartment	\$575,000	13 Oct 2024
	14/51 Kinkora Rd Hawthorn	2	Apartment	\$705,000	12 Oct 2024
	61 Mason St Hawthorn	2	House	\$1,700,000	12 Oct 2024
	5/4 Lisson Gr Hawthorn	2	Unit	\$720,000	10 Oct 2024
	405A/71 Riversdale Rd Hawthorn	1	Strata Unit/Flat	\$110,000	10 Oct 2024



Hawthorn Office Level 4, 248 Burwood Road, Hawthorn 03 9810 5000

jelliscraig.com.au

Data is current as of PDF generation date 01/12/2024

- \* Updated Quarterly for the past 12 months
- ^ Updated daily for the past quarter
- ~ Updated daily: 33 recent results.

This publication contains data, analytics, statistics and other information supplied by PROPERTYDATAONLINE PTY LTD (PropertyData). The data provided in this publication is of a general nature and should not be construed as specific advice or relied upon in lieu of appropriate professional advice.

PropertyData relies upon data supplied by third parties and while the data is checked and reviewed, PropertyData does not warrant the accuracy or completeness of the information to the full extent permitted by the law and excludes all loss or damage howsoever arising (including through negligence) in connection with the data supplied by PropertyData. The State of Victoria owns the copyright in the Property Sales Data and reproduction of that data in any way without the consent of the State of Victoria will constitute a breach of the Copyright Act 1968 (cth). The State of Victoria does not warrant the accuracy or completeness of the Property Sales Data and any person using or relying upon such information does so on the basis that the State of Victoria accepts no responsibility or liability whatsoever for any errors, faults, defects or omissions in the information supplied.