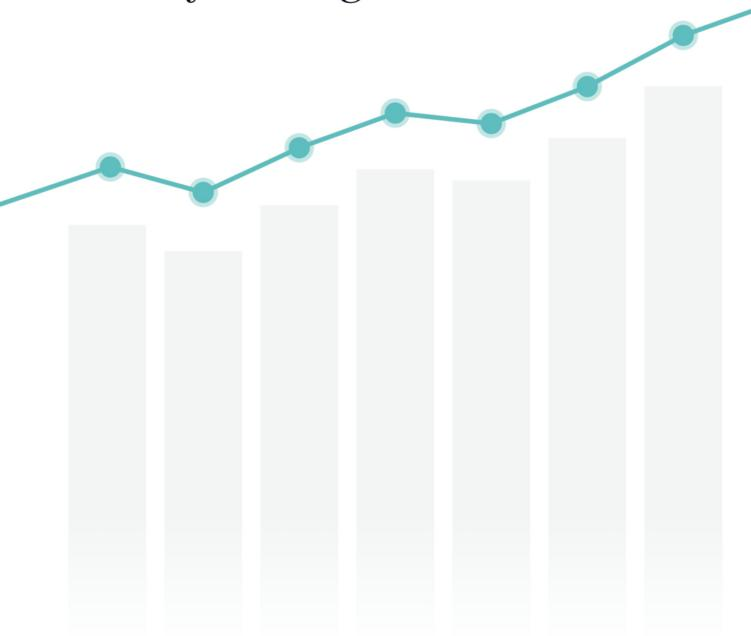
Jellis Craig



Suburb Report

Know your neighbourhood.



Property Prices

Median House Price

Median Unit Price

Median

Quarterly Price Change

Median

Quarterly Price Change

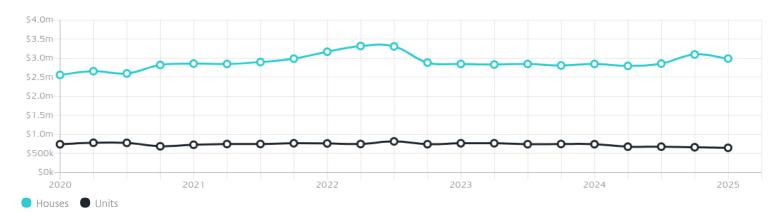
\$2.99m

-3.50% \

\$650k

*-*2.25% ↓

Quarterly Price Change

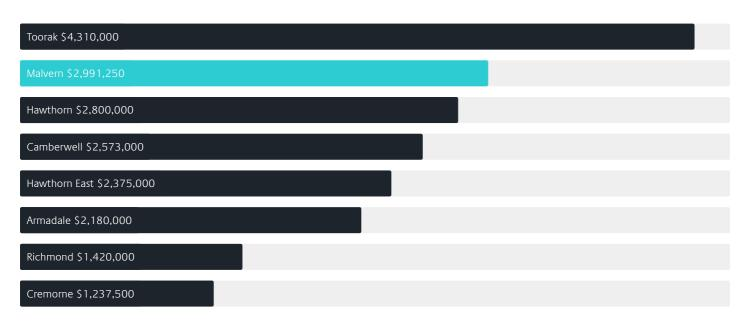




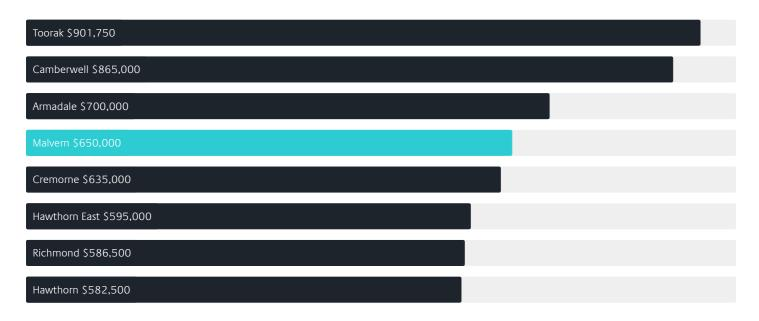
1

Surrounding Suburbs

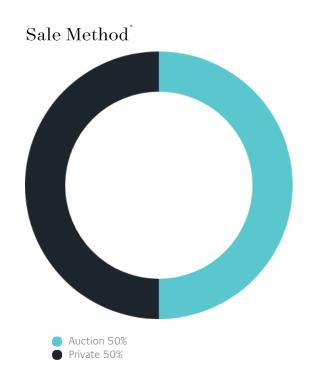
Median House Sale Price



Median Unit Sale Price



Sales Snapshot



Auction Clearance Rate

79.31%

Median Days on Market

25 days

Average Hold Period*

7.0 years

Insights

Dwelling Type

Houses 46%
Units 54%

Ownership

Owned Outright 45% Mortgaged 30% Rented 25%

Population [^]

9,929

Median Asking Rent per week*

\$1,075

Population Growth

-1.36%

Rental Yield*

2.05%

Median Age[^]

44 years

Median Household Size

2.3 people

Sold Properties

Discover a snapshot of the most recent results for this suburb, to view the full 12 months of sales history, please go to jelliscraig.com.au/suburbinsights

Address		Bedrooms	Туре	Price	Sold
	2/1 Childers Rd MALVERN	2	Apartment	\$800,000	24 May 2025
	5/10 Lysterville Av Malvern	2	Unit	\$735,000	24 May 2025
	7/172 Wattletree Rd Malvern	2	Apartment	\$615,000	30 Apr 2025
	210/36 Bonview Rd Malvern	2	Apartment	\$595,000	23 Apr 2025
	8/1220 Malvern Rd Malvern	1	Strata Unit/Flat	\$418,000	16 Apr 2025
	108/1228 Malvern Rd Malvern	1	Apartment	\$415,000	16 Apr 2025
	15 Cummins Gr Malvern	3	House	\$1,912,000	09 Apr 2025
	65 Jordan St Malvern	2	House	\$2,204,000	05 Apr 2025
	101/1220 Malvern Rd Malvern	3	Strata Unit/Flat	\$880,000	01 Apr 2025
100	2/58 Cawkwell St Malvern	2	Unit	\$590,000	17 Mar 2025
	2/36 Bonview Rd Malvern	1	Unit	\$420,000	06 Mar 2025
	2/1228 Malvern Rd Malvern	1	Strata Unit/Flat	\$419,000	06 Mar 2025

MALVERN SUBURB REPORT

Sold Properties

Address		Bedrooms	Туре	Price	Sold
	24/65 Station St Malvern	2	Apartment	\$673,000	06 Mar 2025
	31 Mckinley Av Malvern	4	House	\$4,050,000	04 Mar 2025
	7 Graves La Malvern	3	House	\$2,500,000	04 Mar 2025
	70 Stanhope St Malvern	3	House	\$2,837,000	01 Mar 2025
	9/7 Warner St Malvern	2	Apartment	\$710,000	01 Mar 2025
	6/236 Wattletree Rd Malvern	2	Apartment	\$580,000	28 Feb 2025
	46 Mcarthur St Malvern	3	House	\$2,388,000	25 Feb 2025
	1 Thanet St Malvern	3	House	\$2,635,000	22 Feb 2025
A Thronbi	36 Dixon St MALVERN	2	House	\$3,200,000	22 Feb 2025
	16 Ashley Gr Malvern	3	House	\$3,820,000	22 Feb 2025
	13 Thanet St Malvern	3	House	\$2,190,000	22 Feb 2025
	30 Alice St Malvern	4	Townhouse	\$3,390,000	22 Feb 2025

MALVERN SUBURB REPORT

Sold Properties

Address		Bedrooms	Туре	Price	Sold
	113/14 Elizabeth St Malvern	2	Strata Unit/Flat	\$708,000	20 Feb 2025
	2/35-37 Winter St Malvern	2	Apartment	\$705,000	18 Feb 2025
	307/36 Bonview Rd Malvern	1	Unit	\$460,200	17 Feb 2025
	317/14 Elizabeth St Malvern	1	Strata Unit/Flat	\$385,000	15 Feb 2025
	4/9 Ascot St Malvern	1	Unit	\$407,500	15 Feb 2025
	2/35 Winter St Malvern	2	Strata Unit/Flat	\$705,000	15 Feb 2025
Sold	42 Mcarthur St Malvern	2	House	\$2,200,000	14 Feb 2025
	104/1 Norfolk Pl Malvern	2	Apartment	\$880,020	12 Feb 2025
	214/14 Elizabeth St Malvern	1	Apartment	\$395,000	10 Feb 2025
	104/1228 Malvern Rd Malvern	2	Apartment	\$710,000	09 Feb 2025
	59 Elizabeth St Malvern	3	House	\$3,900,000	07 Feb 2025
	202/36 Bonview Rd Malvern	1	Apartment	\$427,000	03 Feb 2025



Armadale Office 1215 High Street, Armadale 03 9864 5000

jelliscraig.com.au

Data is current as of PDF generation date 01/06/2025

- * Updated Quarterly for the past 12 months
- ^ Updated daily for the past quarter
- ~ Updated daily: 33 recent results.

This publication contains data, analytics, statistics and other information supplied by PROPERTYDATAONLINE PTY LTD (PropertyData). The data provided in this publication is of a general nature and should not be construed as specific advice or relied upon in lieu of appropriate professional advice.

PropertyData relies upon data supplied by third parties and while the data is checked and reviewed, PropertyData does not warrant the accuracy or completeness of the information to the full extent permitted by the law and excludes all loss or damage howsoever arising (including through negligence) in connection with the data supplied by PropertyData. The State of Victoria owns the copyright in the Property Sales Data and reproduction of that data in any way without the consent of the State of Victoria will constitute a breach of the Copyright Act 1968 (cth). The State of Victoria does not warrant the accuracy or completeness of the Property Sales Data and any person using or relying upon such information does so on the basis that the State of Victoria accepts no responsibility or liability whatsoever for any errors, faults, defects or omissions in the information supplied.