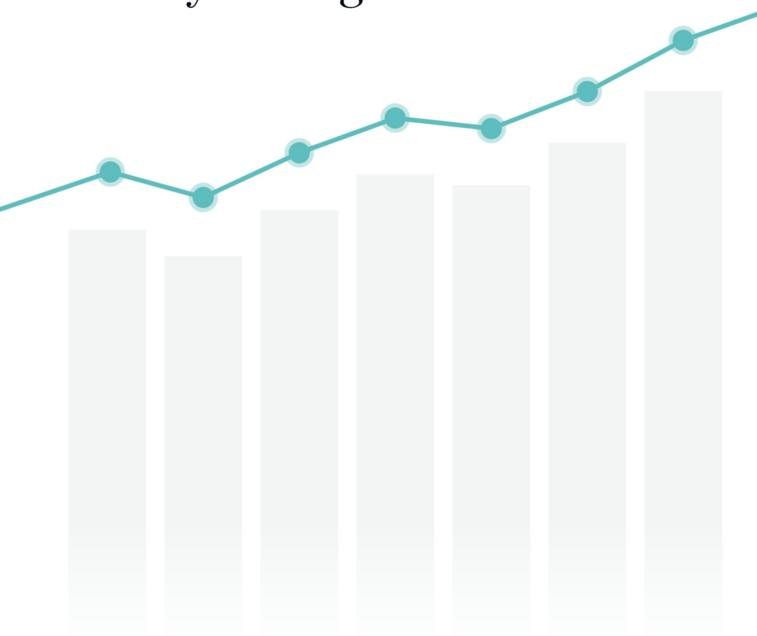
Jellis Craig



Suburb Report

Know your neighbourhood.



Property Prices

Median House Price

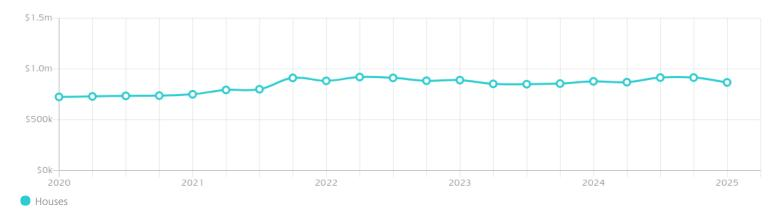
Median

Quarterly Price Change

\$868k

-5.19% \

Quarterly Price Change





1

Surrounding Suburbs

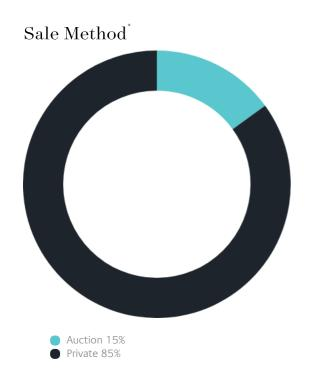
Median House Sale Price

Kilsyth South \$1,200,000
Scoresby \$975,000
Montrose \$947,500
Mount Dandenong \$900,000
Bayswater North \$885,000
Ferntree Gully \$880,000
Bayswater \$879,000
The Basin \$867,500
Boronia \$849,000
Kilsyth \$800,000

Median Unit Sale Price

Scoresby \$740,000
Kilsyth \$690,000
Bayswater \$687,500
Ferntree Gully \$685,000
Boronia \$662,000
Bayswater North \$661,500

Sales Snapshot



Auction Clearance Rate

100%

Median Days on Market

26 days

Average Hold Period^{*}

6.6 years

Insights

Dwelling Type

Houses 95%Units 5%

Ownership

Owned Outright 38% Mortgaged 55% Rented 7%

Population [^]

4,497

Median Asking Rent per week*

\$600

Population Growth

1.83%

Rental Yield*

3.13%

Median Age[^]

40 years

Median Household Size

2.7 people

Sold Properties

Discover a snapshot of the most recent results for this suburb, to view the full 12 months of sales history, please go to jelliscraig.com.au/suburbinsights

Address		Bedrooms	Туре	Price	Sold
	56 Bayview Cr The Basin	3	House	\$875,000	14 May 2025
	47 Government Rd The Basin	3	House	\$830,000	08 May 2025
	39 Inverness Av The Basin	3	House	\$825,000	08 May 2025
	85 Bayview Cr The Basin	3	House	\$905,000	02 May 2025
	8 Claremont Av The Basin	3	House	\$785,000	15 Apr 2025
	79 Miller Rd The Basin	3	House	\$765,000	08 Apr 2025
	1/23 Waratah Av The Basin	3	House	\$785,000	03 Apr 2025
	3/48 Arcadia Av The Basin	3	Unit	\$695,000	02 Apr 2025
	1 Frances St The Basin	4	House	\$755,000	19 Mar 2025
	2A Carnarvon Av The Basin	4	House	\$930,000	15 Mar 2025
	23 Toorak Av The Basin	3	House	\$818,500	26 Feb 2025
	329 Forest Rd The Basin	2	House	\$895,000	22 Feb 2025

Sold Properties²

Address		Bedrooms	Туре	Price	Sold
	28 Inverness Av The Basin	4	House	\$1,060,000	20 Feb 2025
	6 Old Forest Rd The Basin	3	House	\$798,000	11 Feb 2025
None	1383 Mountain Hwy The Basin	3	House	\$831,000	07 Feb 2025
None	21 Democrat Dr The Basin	3	House	\$865,000	05 Feb 2025
Average	29 Waratah Av The Basin	3	House	\$785,000	01 Feb 2025
	1/1246 Mountain Hwy The Basin	3	House	\$865,000	22 Jan 2025
	29 Miller Rd The Basin	3	House	\$775,000	21 Jan 2025
	22 Arcadia Av The Basin	3	House	\$990,000	14 Jan 2025
LEE	1/1250 Mountain Hwy The Basin	3	House	\$716,000	21 Dec 2024
	8 Rome Beauty Av The Basin	3	House	\$812,000	07 Dec 2024
	53 Bayview Cr The Basin	4	House	\$915,000	07 Dec 2024
	13 Winby Ct The Basin	4	House	\$360,000	02 Dec 2024

Sold Properties²

Address		Bedrooms	Туре	Price	Sold
	101 Basin Olinda Rd The Basin	4	House	\$2,370,000	02 Dec 2024
	24 Golden Gr The Basin	3	House	\$818,000	27 Nov 2024
	23 Stuart St The Basin	4	House	\$1,065,000	21 Nov 2024
	48 Conyers St The Basin	4	House	\$1,335,000	21 Nov 2024
	6 Cleve Av The Basin	3	House	\$805,000	21 Nov 2024
	17/49 Democrat Dr The Basin	3	Unit	\$772,000	16 Nov 2024
D	8 Doongalla Rd THE BASIN	5	House	\$1,320,000	30 Oct 2024
	51 Government Rd The Basin	2	House	\$562,000	24 Oct 2024
PODS somy (opprox.)	51-53 Government Rd The Basin	3	House	\$562,000	24 Oct 2024
Roy While	1/48 Arcadia Av The Basin	2	Flat/Unit/Apartment	\$619,000	22 Oct 2024
	47 Democrat Dr The Basin	3	House	\$850,000	21 Oct 2024
	3 Verbena Av The Basin	3	House	\$942,000	19 Oct 2024



Ringwood Office 90 Maroondah Hwy, Ringwood 03 9870 6211

jelliscraig.com.au

Data is current as of PDF generation date 01/06/2025

- * Updated Quarterly for the past 12 months
- ^ Updated daily for the past quarter
- ~ Updated daily: 33 recent results.

This publication contains data, analytics, statistics and other information supplied by PROPERTYDATAONLINE PTY LTD (PropertyData). The data provided in this publication is of a general nature and should not be construed as specific advice or relied upon in lieu of appropriate professional advice.

PropertyData relies upon data supplied by third parties and while the data is checked and reviewed, PropertyData does not warrant the accuracy or completeness of the information to the full extent permitted by the law and excludes all loss or damage howsoever arising (including through negligence) in connection with the data supplied by PropertyData. The State of Victoria owns the copyright in the Property Sales Data and reproduction of that data in any way without the consent of the State of Victoria will constitute a breach of the Copyright Act 1968 (cth). The State of Victoria does not warrant the accuracy or completeness of the Property Sales Data and any person using or relying upon such information does so on the basis that the State of Victoria accepts no responsibility or liability whatsoever for any errors, faults, defects or omissions in the information supplied.