# Jellis Craig

TOORAK

# Suburb Report

Know your neighbourhood.



## Property Prices

Median House Price

Median Unit Price

Median

Quarterly Price Change

Median

Quarterly Price Change

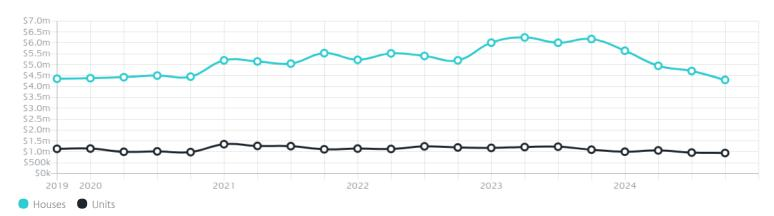
\$4.30m


-8.70% \

\$945k

*-*2.12%↓

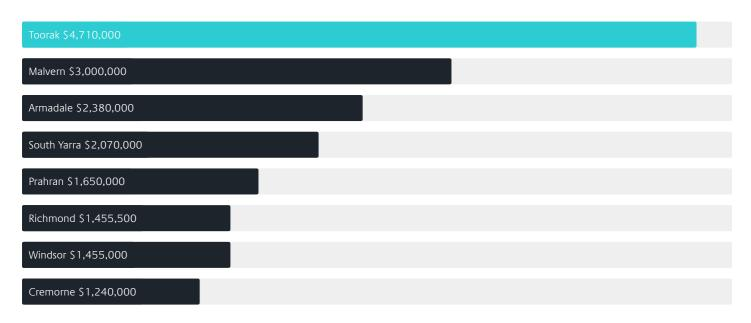
## Quarterly Price Change



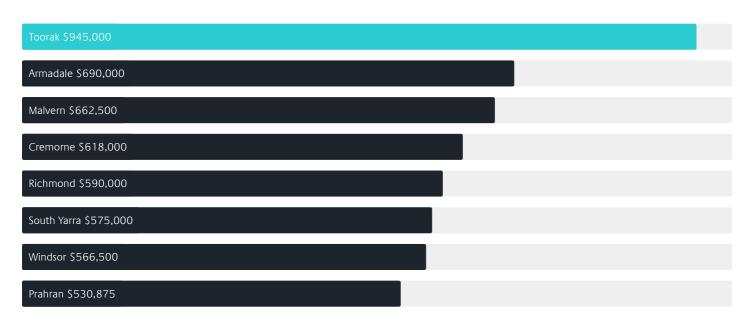


## Surrounding Suburbs

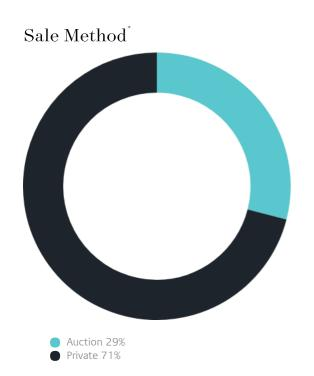
### Median House Sale Price



#### Median Unit Sale Price\*



## Sales Snapshot



Auction Clearance Rate

66.67%

Median Days on Market

32 days

Average Hold Period\*

6.3 years

## Insights

Dwelling Type

Houses 30% Units 70%

Ownership

Owned Outright 47% Mortgaged 25% Rented 28%

Population î

12,817

Median Asking Rent per week\*

\$1,300

Population Growth

-0.71%

Rental Yield\*

1.44%

Median Age<sup>^</sup>

47 years

Median Household Size

2.1 people

# Sold Properties

Discover a snapshot of the most recent results for this suburb, to view the full 12 months of sales history, please go to jelliscraig.com.au/suburbinsights

Address		Bedrooms	Туре	Price	Sold
	9/53 Grange Rd Toorak	2	Apartment	\$765,000	16 Jan 2025
No.	7   637 Toorak Rd TOORAK	1	Apartment	\$470,000	19 Dec 2024
	44/546 Toorak Rd Toorak	3	Apartment	\$1,600,000	14 Dec 2024
	61 Washington St Toorak	2	House	\$1,625,000	12 Dec 2024
	9/732 Orrong Rd Toorak	2	Unit	\$775,000	09 Dec 2024
	4/631 Orrong Rd Toorak	3	House	\$2,600,000	07 Dec 2024
	9/34 Mathoura Rd TOORAK	1	Strata Unit/Flat	\$389,000	02 Dec 2024
	2/68 Mathoura Rd Toorak	1	Apartment	\$480,000	25 Nov 2024
	1/631 Malvern Rd Toorak	2	Unit	\$800,000	23 Nov 2024
	5/16 Woorigoleen Rd Toorak	3	Apartment	\$1,720,000	16 Nov 2024
	67/145 Canterbury Rd Toorak	1	Strata Unit/Flat	\$210,000	13 Nov 2024
	3/558 Toorak Rd Toorak	2	Strata Unit/Flat	\$650,000	08 Nov 2024

#### TOORAK SUBURB REPORT

# Sold Properties<sup>2</sup>

Address		Bedrooms	Туре	Price	Sold
	24 Carters Av Toorak	3	House	\$2,325,000	04 Nov 2024
A TE	1/93 Mathoura Rd Toorak	2	Unit	\$710,000	01 Nov 2024
	4/558 Toorak Rd Toorak	2	Apartment	\$540,000	30 Oct 2024
	4/1a Washington St Toorak	2	Apartment	\$501,000	29 Oct 2024
	38/530 Toorak Rd Toorak	2	Apartment	\$623,795	28 Oct 2024
	2/705 Malvern Rd TOORAK	2	Unit	\$1,125,000	26 Oct 2024
DI	2/522 Toorak Rd Toorak	3	Unit	\$990,000	25 Oct 2024
hodengatur	2/76 Mathoura Rd Toorak	1	Strata Unit/Flat	\$530,000	23 Oct 2024
	5/1a Washington St Toorak	2	Strata Unit/Flat	\$545,800	23 Oct 2024
	2/151 Canterbury Rd Toorak	2	Apartment	\$1,340,000	21 Oct 2024
	16/512 Toorak Rd Toorak	3	Unit	\$1,586,000	19 Oct 2024
	4/28 Mathoura Rd Toorak	1	Apartment	\$391,000	19 Oct 2024

#### TOORAK SUBURB REPORT

# Sold Properties

Address		Bedrooms	Туре	Price	Sold
	8/3 Struan St Toorak	1	Apartment	\$440,000	18 Oct 2024
	2/551 Toorak Rd TOORAK	4	Townhouse	\$1,780,000	17 Oct 2024
	4/82 Mathoura Rd Toorak	3	Apartment	\$4,050,000	17 Oct 2024
	24 Montalto Av Toorak	4	House	\$7,240,000	12 Oct 2024
	16/14 Springfield Av Toorak	1	Apartment	\$505,500	12 Oct 2024
	11/411 Toorak Rd Toorak	2	Apartment	\$655,000	11 Oct 2024
	23/50 Ross St Toorak	2	Apartment	\$1,510,000	07 Oct 2024
The same of the sa	11/5 Gordon St Toorak	1	Apartment	\$300,000	07 Oct 2024
	8/2 Douglas St Toorak	1	Apartment	\$466,000	05 Oct 2024
	6/1 Balfour St Toorak	3	Apartment	\$1,492,000	05 Oct 2024
	21/417 Toorak Rd Toorak	3	Unit	\$870,000	05 Oct 2024
	5 Selborne Rd TOORAK	3	House	\$3,700,000	03 Oct 2024



Armadale Office 1215 High Street, Armadale 03 9864 5000

jelliscraig.com.au

Data is current as of PDF generation date 20/01/2025

- \* Updated Quarterly for the past 12 months
- ^ Updated daily for the past quarter
- ~ Updated daily: 33 recent results.

This publication contains data, analytics, statistics and other information supplied by PROPERTYDATAONLINE PTY LTD (PropertyData). The data provided in this publication is of a general nature and should not be construed as specific advice or relied upon in lieu of appropriate professional advice.

PropertyData relies upon data supplied by third parties and while the data is checked and reviewed, PropertyData does not warrant the accuracy or completeness of the information to the full extent permitted by the law and excludes all loss or damage howsoever arising (including through negligence) in connection with the data supplied by PropertyData. The State of Victoria owns the copyright in the Property Sales Data and reproduction of that data in any way without the consent of the State of Victoria will constitute a breach of the Copyright Act 1968 (cth). The State of Victoria does not warrant the accuracy or completeness of the Property Sales Data and any person using or relying upon such information does so on the basis that the State of Victoria accepts no responsibility or liability whatsoever for any errors, faults, defects or omissions in the information supplied.