# Jellis Craig

TOORAK

# Suburb Report

Know your neighbourhood.



## Property Prices

Median House Price

Median Unit Price

Median

Quarterly Price Change

Median

Quarterly Price Change

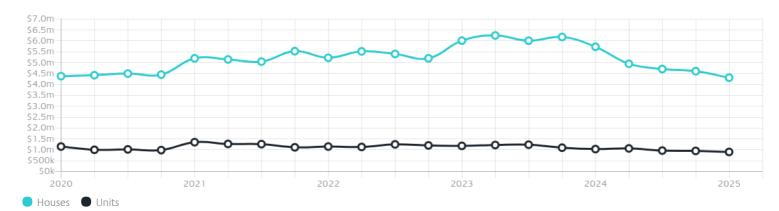
\$4.31m

-6.50% <del>\</del>

\$902k

-5.07% \

## Quarterly Price Change

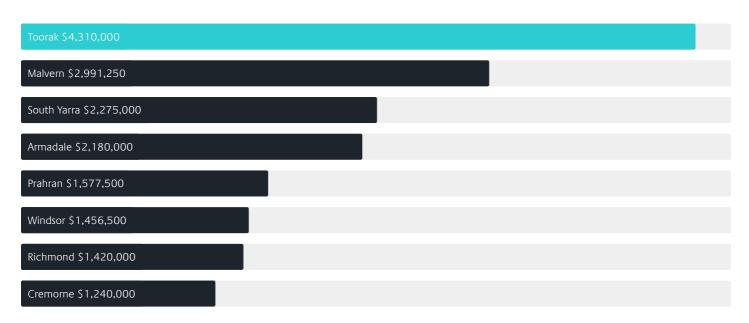




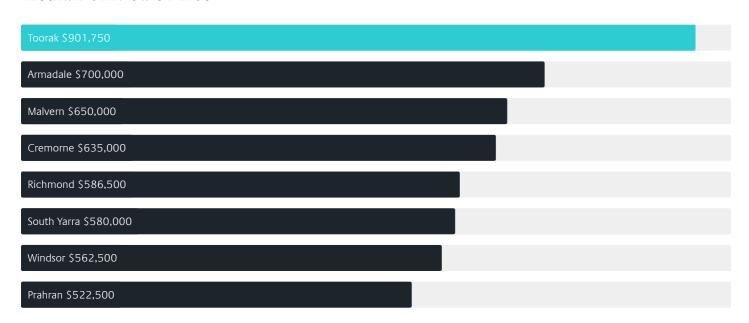
1

## Surrounding Suburbs

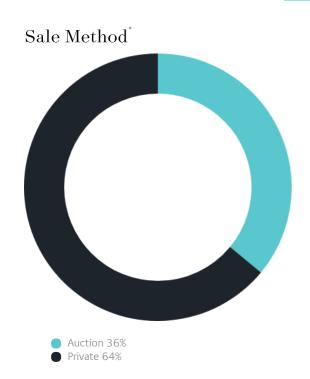
### Median House Sale Price



#### Median Unit Sale Price



## Sales Snapshot



Auction Clearance Rate

81.48%

Median Days on Market

25 days

Average Hold Period\*

6.3 years

## Insights

Dwelling Type



Ownership

Owned Outright 47% Mortgaged 25% Rented 28%

Population <sup>^</sup>

12,817

Median Asking Rent per week\*

\$1,300

Population Growth

-0.71%

Rental Yield\*

1.44%

Median Age<sup>^</sup>

47 years

Median Household Size

2.1 people

# Sold Properties

Discover a snapshot of the most recent results for this suburb, to view the full 12 months of sales history, please go to jelliscraig.com.au/suburbinsights

Address		Bedrooms	Туре	Price	Sold
	1/409 Toorak Rd Toorak	5	House	\$338,000	15 Apr 2025
1	5/24 Mathoura Rd Toorak	2	Apartment	\$822,500	10 Apr 2025
	1/212a Kooyong Rd TOORAK	3	Apartment	\$3,300,000	04 Apr 2025
	3/212a Kooyong Rd Toorak	2	Apartment	\$2,600,000	04 Apr 2025
	2/212a Kooyong Rd Toorak	3	Apartment	\$3,200,000	04 Apr 2025
	4/777 Malvern Rd Toorak	3	Apartment	\$1,800,000	02 Apr 2025
	5/37a Canterbury Rd Toorak	2	Apartment	\$1,285,000	31 Mar 2025
	5 Vista Gr Toorak	8	House	\$5,500,000	31 Mar 2025
	25 Evelina Rd Toorak	3	House	\$2,088,000	29 Mar 2025
	12/2-4 Ruabon Rd Toorak	2	Apartment	\$575,000	22 Mar 2025
	21/512 Toorak Rd Toorak	3	Apartment	\$1,910,000	22 Mar 2025
	13/415 Toorak Rd Toorak	3	Apartment	\$1,050,000	15 Mar 2025

#### TOORAK SUBURB REPORT

# Sold Properties<sup>2</sup>

Address		Bedrooms	Туре	Price	Sold
	5/5 Selwyn Ct Toorak	2	Apartment	\$770,000	15 Mar 2025
	10/16 Springfield Av Toorak	3	Unit	\$900,000	15 Mar 2025
	9/83 Mathoura Rd Toorak	1	Strata Unit/Flat	\$400,000	12 Mar 2025
	10/789 Malvern Rd Toorak	2	Apartment	\$565,000	10 Mar 2025
	5 May Rd Toorak	2	House	\$3,100,000	04 Mar 2025
	32 Lansell Rd Toorak	3	House	\$4,355,000	01 Mar 2025
	7/646 Toorak Rd Toorak	2	Strata Unit/Flat	\$617,000	28 Feb 2025
	6/209a Kooyong Rd Toorak	3	Apartment	\$2,925,000	28 Feb 2025
	10/8 Washington St Toorak	1	Apartment	\$595,000	28 Feb 2025
	16/145 Canterbury Rd Toorak	1	Strata Unit/Flat	\$245,000	27 Feb 2025
	104/715 Malvern Rd Toorak	2	Apartment	\$850,000	22 Feb 2025
	3/530 Toorak Rd Toorak	1	Apartment	\$605,000	22 Feb 2025

#### TOORAK SUBURB REPORT

# Sold Properties<sup>2</sup>

Address		Bedrooms	Туре	Price	Sold
	1/4 Glyndebourne Av Toorak	3	Unit	\$840,000	20 Feb 2025
	3/4 Maple Gr Toorak	3	Apartment	\$1,690,000	20 Feb 2025
	13/1 Ruabon Rd Toorak	2	Apartment	\$513,000	19 Feb 2025
	18/24 Springfield Av Toorak	3	Strata Unit/Flat	\$1,030,000	19 Feb 2025
	16/38 Grange Rd Toorak	3	Townhouse	\$902,500	19 Feb 2025
	6/226a Kooyong Rd Toorak	4	House	\$3,900,000	15 Feb 2025
	5/2a Myoora Rd Toorak	1	Strata Unit/Flat	\$376,000	15 Feb 2025
	1 Landen Pl Toorak	3	Strata Unit/Townhouse	\$2,630,000	13 Feb 2025
The state of the s	2/646 Toorak Rd Toorak	2	Apartment	\$688,000	10 Feb 2025
	1/589 Toorak Rd Toorak	3	Apartment	\$2,000,000	10 Feb 2025
	4/27 Wallace Av Toorak	2	Apartment	\$790,000	04 Feb 2025
	304/392a Toorak Rd Toorak	2	Apartment	\$1,385,000	30 Jan 2025



Armadale Office 1215 High Street, Armadale 03 9864 5000

jelliscraig.com.au

Data is current as of PDF generation date 01/05/2025

- \* Updated Quarterly for the past 12 months
- ^ Updated daily for the past quarter
- ~ Updated daily: 33 recent results.

This publication contains data, analytics, statistics and other information supplied by PROPERTYDATAONLINE PTY LTD (PropertyData). The data provided in this publication is of a general nature and should not be construed as specific advice or relied upon in lieu of appropriate professional advice.

PropertyData relies upon data supplied by third parties and while the data is checked and reviewed, PropertyData does not warrant the accuracy or completeness of the information to the full extent permitted by the law and excludes all loss or damage howsoever arising (including through negligence) in connection with the data supplied by PropertyData. The State of Victoria owns the copyright in the Property Sales Data and reproduction of that data in any way without the consent of the State of Victoria will constitute a breach of the Copyright Act 1968 (cth). The State of Victoria does not warrant the accuracy or completeness of the Property Sales Data and any person using or relying upon such information does so on the basis that the State of Victoria accepts no responsibility or liability whatsoever for any errors, faults, defects or omissions in the information supplied.