

TULLAMARINE

Suburb Report

Know your neighbourhood.



Property Prices

Median House Price

Median Unit Price

Median

Quarterly Price Change

Median

Quarterly Price Change

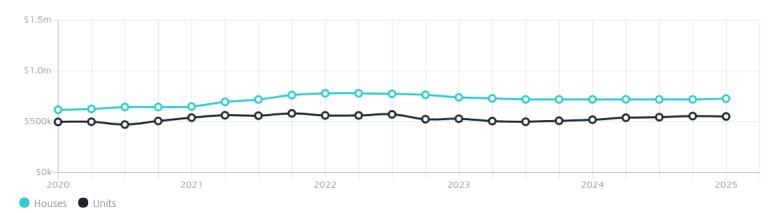
\$728k

1.11% ↑

\$552k

-0.71% \

Quarterly Price Change

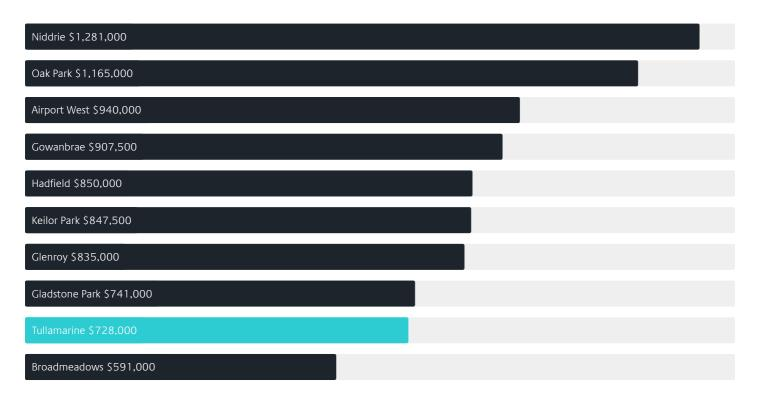




1

Surrounding Suburbs

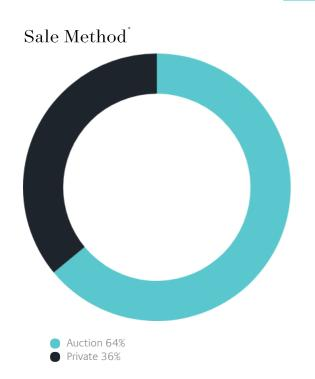
Median House Sale Price



Median Unit Sale Price

Niddrie \$741,250
Airport West \$710,000
Oak Park \$665,000
Hadfield \$630,000
Glenroy \$598,000
Tullamarine \$552,000
Broadmeadows \$470,000

Sales Snapshot



Auction Clearance Rate

82.76%

Median Days on Market

27 days

Average Hold Period*

7.6 years

Insights

Dwelling Type

Houses 59%
Units 41%

Ownership

Owned Outright 35% Mortgaged 34% Rented 31%

Population [^]

6,733

Median Asking Rent per week*

\$520

Population Growth

1.94%

Rental Yield*

3.8%

Median Age[^]

39 years

Median Household Size

2.3 people

Sold Properties^a

Discover a snapshot of the most recent results for this suburb, to view the full 12 months of sales history, please go to jelliscraig.com.au/suburbinsights

Address		Bedrooms	Туре	Price	Sold
	17 Strathconnon Sq Tullamarine	3	House	\$715,000	24 Apr 2025
	39 Tadstan Dr Tullamarine	4	House	\$695,000	14 Apr 2025
	19/112A Mickleham Rd Tullamarine	2	House	\$465,500	12 Apr 2025
TITE:	1/1 Banksia Gr Tullamarine	3	Unit	\$642,500	12 Apr 2025
	33 Fisher Gr Tullamarine	3	House	\$800,000	12 Apr 2025
	65b Derby St Tullamarine	3	Townhouse	\$810,000	08 Apr 2025
	2/117 Mickleham Rd Tullamarine	3	House	\$635,000	07 Apr 2025
ONION	18 Phelan Ct Tullamarine	3	House	\$755,000	05 Apr 2025
	2/139 Melrose Dr TULLAMARINE	2	Unit	\$362,500	05 Apr 2025
	2/76 Broadmeadows Rd Tullamarine	3	Townhouse	\$695,000	02 Apr 2025
	94 Sharps Rd Tullamarine	3	House	\$610,000	29 Mar 2025
	2/29 Broadmeadows Rd Tullamarine	2	Unit	\$340,000	28 Mar 2025

Sold Properties²

Address		Bedrooms	Туре	Price	Sold
	4/75 Derby St Tullamarine	2	Unit	\$470,000	27 Mar 2025
	19 Shawlands Dr Tullamarine	5	House	\$980,000	25 Mar 2025
	7/368-370 Melrose Dr Tullamarine	2	Townhouse	\$455,000	23 Mar 2025
JASON	35A Eumarella St Tullamarine	3	House	\$727,000	20 Mar 2025
	1/2 Warwick Pl Tullamarine	3	House	\$784,000	20 Mar 2025
	2/2 Burvale Ct Tullamarine	3	House	\$750,000	15 Mar 2025
	3/23 Carol Gr Tullamarine	3	Townhouse	\$694,000	15 Mar 2025
JASON	2 Tracey St TULLAMARINE	3	House	\$881,000	15 Mar 2025
	1/58 Sharps Rd Tullamarine	2	Unit	\$360,000	15 Mar 2025
	54 Catherine Av Tullamarine	5	House	\$940,000	14 Mar 2025
	12 Phelan Ct Tullamarine	3	House	\$750,000	13 Mar 2025
JASON	34 Spring St Tullamarine	4	House	\$725,000	10 Mar 2025

Sold Properties^a

Address		Bedrooms	Туре	Price	Sold
	63 Tadstan Dr Tullamarine	3	House	\$710,000	08 Mar 2025
	3/52 Banksia Gr Tullamarine	3	Unit	\$680,000	07 Mar 2025
	1/40 Banksia Gr Tullamarine	3	Townhouse	\$720,000	05 Mar 2025
	2/9 Malvern Av Tullamarine	3	Villa	\$555,000	05 Mar 2025
	10/368-370 Melrose Dr Tullamarine	2	Unit	\$474,000	03 Mar 2025
To Tas	83 Tadstan Dr Tullamarine	3	House	\$650,000	28 Feb 2025
	103 Churchill Av Tullamarine	3	House	\$890,000	22 Feb 2025
Establishment of the state of t	5 Handsworth Cr Tullamarine	3	House	\$895,000	22 Feb 2025
	2/25 Birch Av Tullamarine	3	House	\$630,000	20 Feb 2025
	3/8 Waratah Av Tullamarine	1	Unit	\$280,000	14 Feb 2025
	2/27 Birch Av Tullamarine	1	Unit	\$365,000	12 Feb 2025
	17 Larissa Av Tullamarine	4	House	\$766,000	08 Feb 2025



Brunswick Office 179 Sydney Rd, Brunswick 03 9387 5888

jelliscraig.com.au

Data is current as of PDF generation date 01/05/2025

- * Updated Quarterly for the past 12 months
- ^ Updated daily for the past quarter
- ~ Updated daily: 33 recent results.

This publication contains data, analytics, statistics and other information supplied by PROPERTYDATAONLINE PTY LTD (PropertyData). The data provided in this publication is of a general nature and should not be construed as specific advice or relied upon in lieu of appropriate professional advice.

PropertyData relies upon data supplied by third parties and while the data is checked and reviewed, PropertyData does not warrant the accuracy or completeness of the information to the full extent permitted by the law and excludes all loss or damage howsoever arising (including through negligence) in connection with the data supplied by PropertyData. The State of Victoria owns the copyright in the Property Sales Data and reproduction of that data in any way without the consent of the State of Victoria will constitute a breach of the Copyright Act 1968 (cth). The State of Victoria does not warrant the accuracy or completeness of the Property Sales Data and any person using or relying upon such information does so on the basis that the State of Victoria accepts no responsibility or liability whatsoever for any errors, faults, defects or omissions in the information supplied.