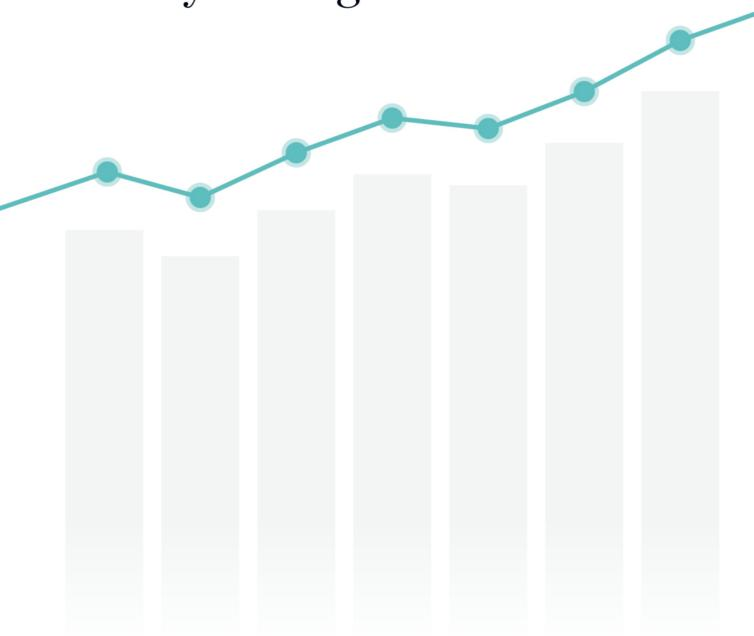


WARRANWOOD

# Suburb Report

Know your neighbourhood.



# Property Prices

Median House Price

Median Unit Price

Median

Quarterly Price Change

Median

Quarterly Price Change

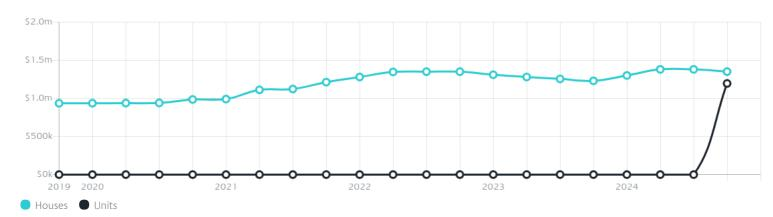
\$1.35m


-2.17%  $\downarrow$ 

\$1.20m

0.00%

### Quarterly Price Change

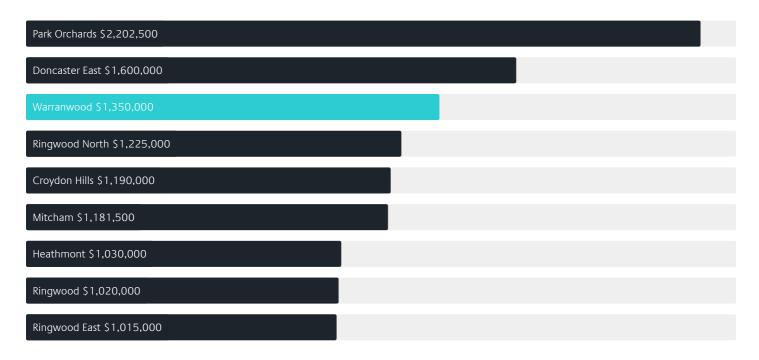




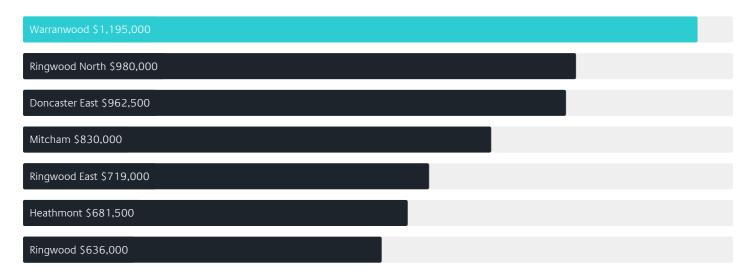
1

# Surrounding Suburbs

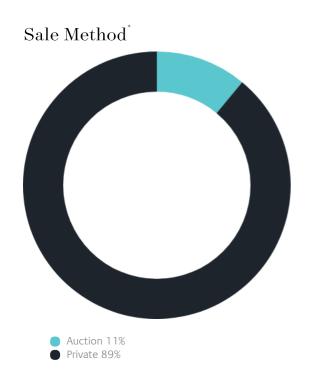
#### Median House Sale Price



#### Median Unit Sale Price



## Sales Snapshot



Auction Clearance Rate

50%

Median Days on Market

29 days

Average Hold Period\*

8.8 years

## Insights

Dwelling Type

● Houses 98% ● Units 2%

Ownership

Owned Outright 39% Mortgaged 53% Rented 8%

Population <sup>^</sup>

4,820

Median Asking Rent per week\*

\$725

Population Growth

0.27%

Rental Yield\*

2.46%

Median Age<sup>^</sup>

41 years

Median Household Size

3.1 people

# Sold Properties<sup>a</sup>

Discover a snapshot of the most recent results for this suburb, to view the full 12 months of sales history, please go to jelliscraig.com.au/suburbinsights

Address		Bedrooms	Туре	Price	Sold
	4 Nalinga Ct Warranwood	4	House	\$1,305,000	16 Mar 2025
	1 Nandina Cl Warranwood	4	House	\$1,240,000	15 Mar 2025
	3 Nalinga Ct Warranwood	3	House	\$1,115,000	11 Mar 2025
	30-32 Merrill Cr Warranwood	5	House	\$1,545,000	06 Mar 2025
	24 Eden Valley Rd Warranwood	4	House	\$1,182,323	04 Mar 2025
	1 Caramut Ct Warranwood	3	House	\$1,000,000	27 Feb 2025
	50 Highfield Av Warranwood	3	House	\$1,108,000	14 Feb 2025
	21 Hexham St Warranwood	4	House	\$1,340,000	08 Feb 2025
Tening A	24 Bridget Ct Warranwood	4	House	\$1,187,000	30 Jan 2025
J. min	9 Landau Dr Warranwood	5	House	\$1,340,500	12 Jan 2025
	8 Blair Ct Warranwood	5	House	\$1,330,000	23 Dec 2024
	38 Wellington Park Dr Warranwood	4	House	\$1,052,000	23 Dec 2024

# Sold Properties<sup>a</sup>

Address		Bedrooms	Туре	Price	Sold
	4 Tulip Ct WARRANWOOD	5	House	\$1,590,000	09 Dec 2024
	18 Highfield Av Warranwood	4	House	\$1,220,000	30 Nov 2024
	9 Howqua Ct Warranwood	4	House	\$1,215,000	28 Nov 2024
	57 Tanbridge Way Warranwood	4	House	\$1,395,000	28 Nov 2024
	37 Brysons Rd Warranwood	5	House	\$2,250,000	25 Nov 2024
	6/44 Warranwood Rd Warranwood	3	Unit	\$850,000	25 Nov 2024
	10 Chivers Ct Warranwood	4	House	\$1,137,500	22 Nov 2024
	11 Trevor Ct Warranwood	4	House	\$1,360,000	21 Nov 2024
	15 Sorrel Cr Warranwood	4	House	\$1,050,000	11 Nov 2024
	4 Landau Dr Warranwood	4	House	\$1,050,000	09 Nov 2024
	2 Silflay Ct Warranwood	5	House	\$1,349,000	08 Nov 2024
	7 Eliana Ct Warranwood	4	House	\$1,140,000	03 Nov 2024

# Sold Properties<sup>a</sup>

Address		Bedrooms	Туре	Price	Sold
A. A	16 Galtymore Cl Warranwood	5	House	\$2,021,420	03 Nov 2024
	6/220 Wonga Rd Warranwood	3	Unit	\$800,000	01 Nov 2024
TIS V	20 Daisy St Warranwood	4	House	\$1,390,000	01 Nov 2024
	6 Braden Brae Dr Warranwood	3	House	\$1,149,000	31 Oct 2024
	16 Blair Ct Warranwood	4	House	\$1,705,000	29 Oct 2024
	5/44 Warranwood Rd Warranwood	3	Unit	\$852,000	26 Oct 2024
	13 Bridget Ct Warranwood	5	House	\$1,600,000	24 Oct 2024
	7/195 Wonga Rd Warranwood	4	Townhouse	\$905,000	23 Oct 2024
120 100	26 Merrill Cr Warranwood	5	House	\$1,665,000	22 Oct 2024
AMUR	212 Wonga Rd Warranwood	2	House	\$640,000	21 Oct 2024
	1/39 Warranwood Rd Warranwood	3	House	\$749,000	18 Oct 2024
	10 Eden Valley Rd Warranwood	4	House	\$1,290,000	14 Oct 2024



Ringwood Office 90 Maroondah Hwy, Ringwood 03 9870 6211

jelliscraig.com.au

Data is current as of PDF generation date 01/04/2025

- \* Updated Quarterly for the past 12 months
- ^ Updated daily for the past quarter
- ~ Updated daily: 33 recent results.

This publication contains data, analytics, statistics and other information supplied by PROPERTYDATAONLINE PTY LTD (PropertyData). The data provided in this publication is of a general nature and should not be construed as specific advice or relied upon in lieu of appropriate professional advice.

PropertyData relies upon data supplied by third parties and while the data is checked and reviewed, PropertyData does not warrant the accuracy or completeness of the information to the full extent permitted by the law and excludes all loss or damage howsoever arising (including through negligence) in connection with the data supplied by PropertyData. The State of Victoria owns the copyright in the Property Sales Data and reproduction of that data in any way without the consent of the State of Victoria will constitute a breach of the Copyright Act 1968 (cth). The State of Victoria does not warrant the accuracy or completeness of the Property Sales Data and any person using or relying upon such information does so on the basis that the State of Victoria accepts no responsibility or liability whatsoever for any errors, faults, defects or omissions in the information supplied.